



































ентар за управљање геопросторним подацима : : Center of Geospatial Information Management : : www.geosrbija.r

## Information system for Real Estate Cadastre

- ▶ ISREC is the system of key importance for the RGA's operational mission
- ▶ ISREC is going to implement all relevant functions towards the provision of the full support to the registration and transactions directly related to the real estate cadastre in the Republic of Serbia
- ▶ The long-term objective is to provide fully electronic transactions in the real estate cadastre; both internally within the RGA and in communication with the clients
  - Service Oriented Architecture (SOA): Modular system, with independent components – modules integrated through services
  - ✓ Centralized system with Web-based interfaces
  - ✓ Central database
  - ✓ All existing data are migrated in the new IS
  - ✓ Software and hardware in line with the standards that promote interoperability of data, applications and technology

Републички геодетски завод :: Republic geodetic authority :: Бухевар војводе Мишића 39 :: Bulevar vojvode Mšlića 39 :: 11000 Београд :: 11000 Belgrade :: www.rgz.gov.rs



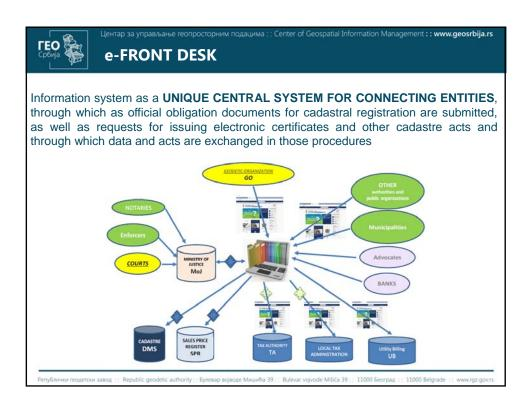














































"a plug-and-play business model that allows multiple participants (producers and consumers) to connect to it, interact with each other and create and exchange value. Also collections of services used for hosting, processing and distributing geospatial data are called platforms."

## Key components of the platform:

- ▶ Data standardisation data schemas, quality rules, life-cycle rules, collection guidelines
- ▶ Data tools for the producers –data life-cycle management, error reporting, data updating tools
- ▶ Data portal finding, evaluating data situational picture, metadata search, quality dashboards
- ▶ Data distribution services, APIs, Analysis and processing services
- Support (community)
- ▶ Management of the ecosystem

Републички геодетски завод :: Republic geodetic authority :: Булевар војводе Мишића 39 :: Bulevar vojvode Mišića 39 :: 11000 Београд :: 11000 Belgrade :: www.rgz.gov.rs















